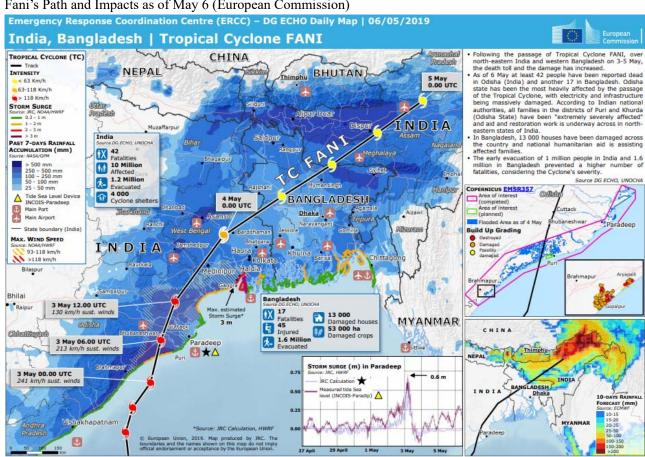
India and Bangladesh

Tropical Cyclone FANI

Most Affected Areas	India and Bangladesh India: Odisha (Puri, Cuttack, Kendrapada and Jagatsinghpur districts), West Bengal and Andhra Pradesh Bangladesh: Khulna and Barisal	Death Toll	78 India: 64 Bangladesh: 14
Landfall	Landed in Puri, Odisha on May 3, 2019	Missing	
Outline	Cyclone Fani, a rare summer cylone in the Bay of Bengal, hit eastern India and Bangladesh. Storm surges and powerful winds blew off roofs, damaged power lines and uprooted countless trees. The state of Odisha and Bangladesh were praised by United Nations for successful evacuation.		No data

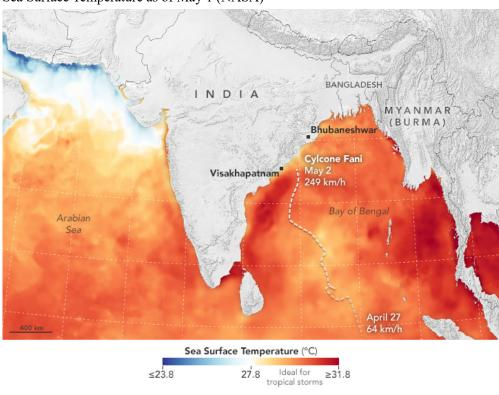
Fani's Path and Impacts as of May 6 (European Commission)



Source: https://erccportal.jrc.ec.europa.eu/getdailymap/docId/2909



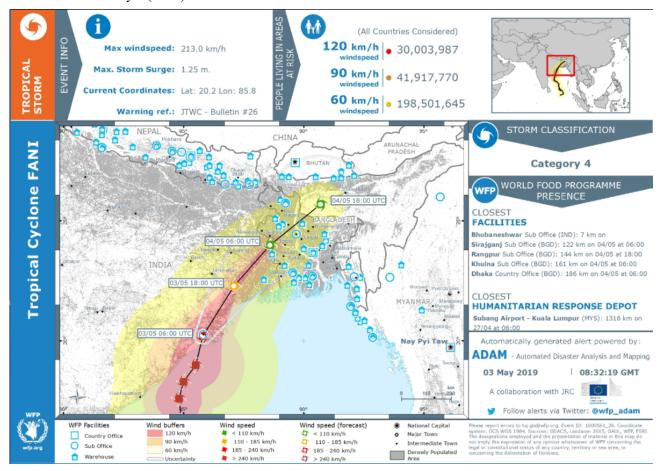
Sea Surface Temperature as of May 1 (NASA)



Warm sea surface temperatures between 30-31 degrees Celsius along with warm, humid air provided fuel for the storm.

Source: https://earthobservatory.nasa.gov/images/144992/fani-threatens-india

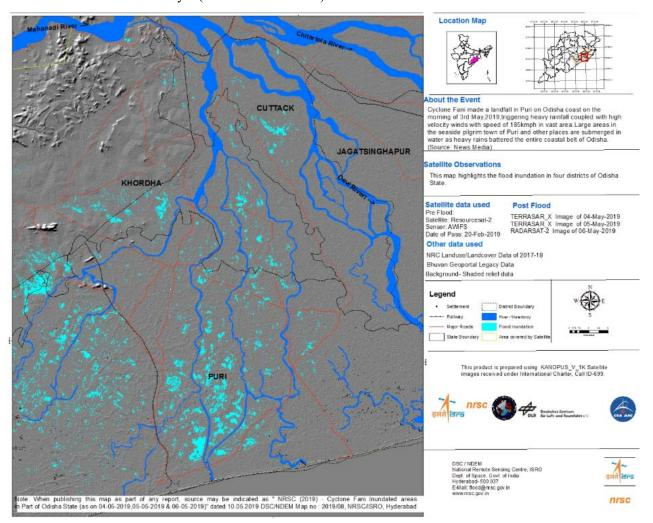
Storm Data as of May 3 (WFP)



Source: http://www.gdacs.org/contentdata/maps/adam/TC/1000561/adam_ts_1000561_26_20190503083013.jpg

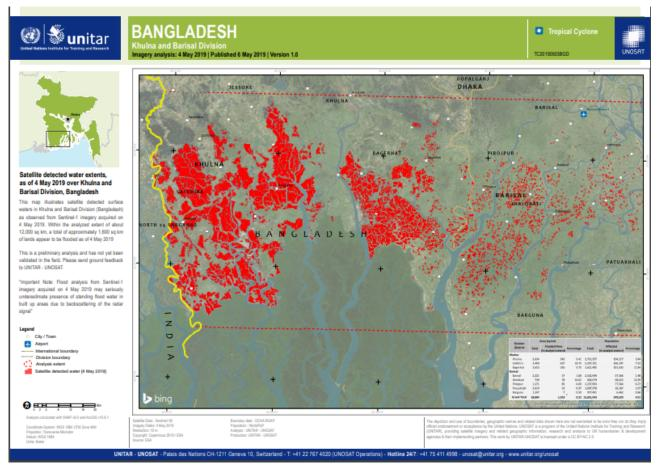


Inundation in Odisha as of May 6 (International Charter)



Source: https://disasterscharter.org/image/journal/article.jpg?img_id=1855449&t=1557729905318

Flooded Area (red) in Bangladesh as of May 4 (United Nations)



Source:

https://reliefweb.int/sites/reliefweb.int/files/resources/UNOSAT_Flood_Overview___Khulna_Barisal_Bangladesh_TC20190503B_GD.pdf

